

PROJECT DATA

1430 DEL PASO BLVD., SACRAMENTO, CA. 95815 1. BUILDING ADDRESS:

2. APN: 275-0125-007-0000 & 275-0125-008-0000

3. ZONING / GENERAL PLAN: C-2-SPD - GENERAL COMMERCIAL/SPECIAL PLANNING DISTRICT

4. SITE AREA: 8,276 PARCEL & 7,200 FROM 15,000 S.F.

PARCEL 27501250080000

5. PROJECT DESCRIPTION:

ICELAND ICE SKATING RINK IS A 13,500 SF (90' X 150') ENCLOSED ICE RINK BUILT IN 1940 IN AN ART DECO STREAMLINED STYLE, AND HOUSES AN OBROUND 70' X 140' SKATING SURFACE. IN 2010 IT WAS DESTROYED BY AN ARSON FIRE. ALL THAT REMAINED STANDING AFTER THE FIRE WERE THE CONCRETE EXTERIOR WALLS. ICELAND HAS OPERATED AS A WINTER SKATING FACILITY SINCE THE FIRE.

THIS PROJECT WILL ENABLE YEAR-ROUND OPERATIONS AT ICELAND. THE PROJECT WILL BE COMPLETED IN 3 PHASES.

PHASE 1: INSTALLATION OF NEW, INSULATED ROOF AND FIRE SPRINKLERS

PHASE 2: COMPLETION OF BUILDING ENVELOPE.

PHASE 3: FACADE RESTORATION.

PHASE 4: INTERIOR FACILITY AND FIXTURES.



1430 DEL PASO BLVD. SACRAMENTO, CA 95815



PROJECT TEAM

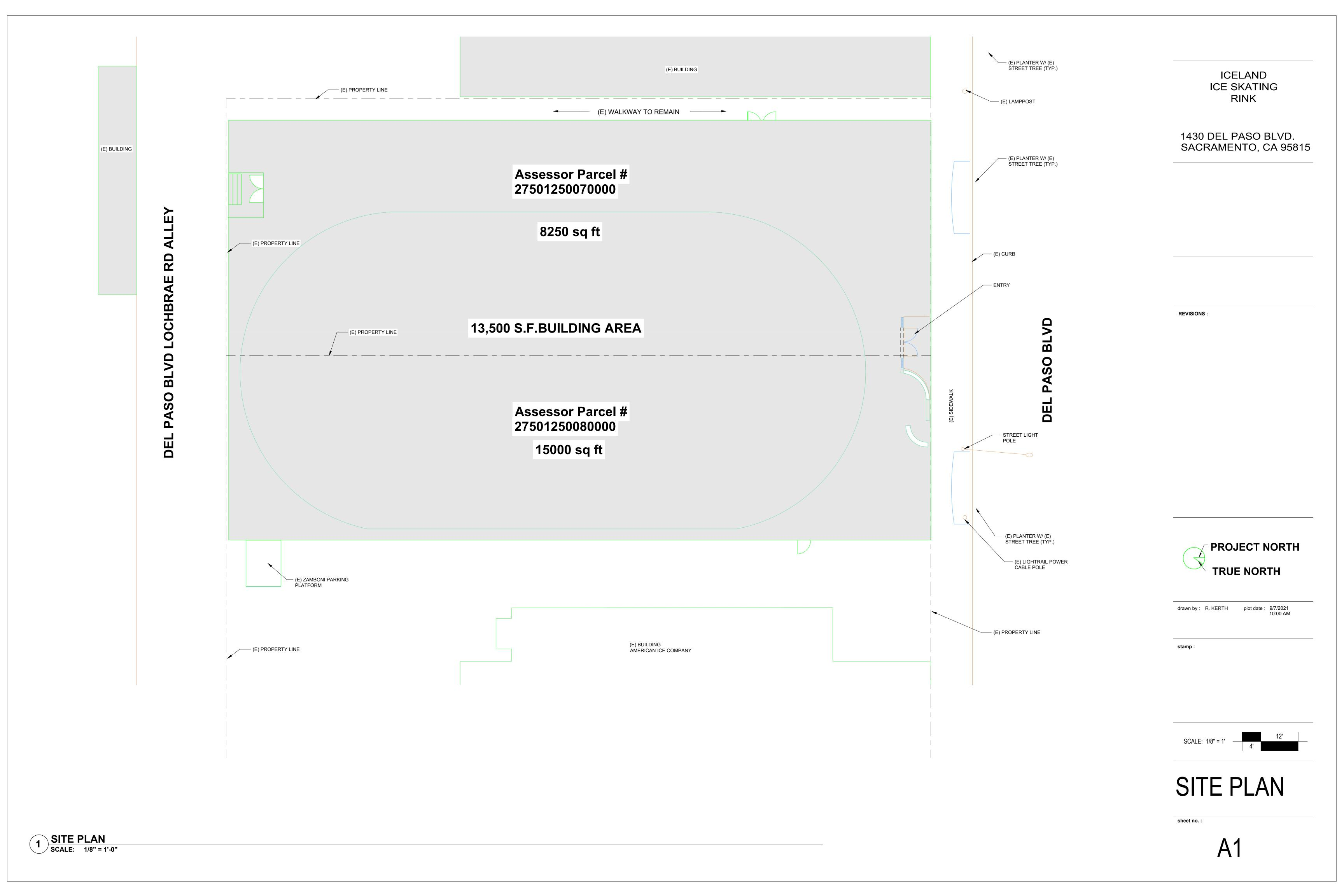
BUILDING OWNER / REPRESENTATIVE

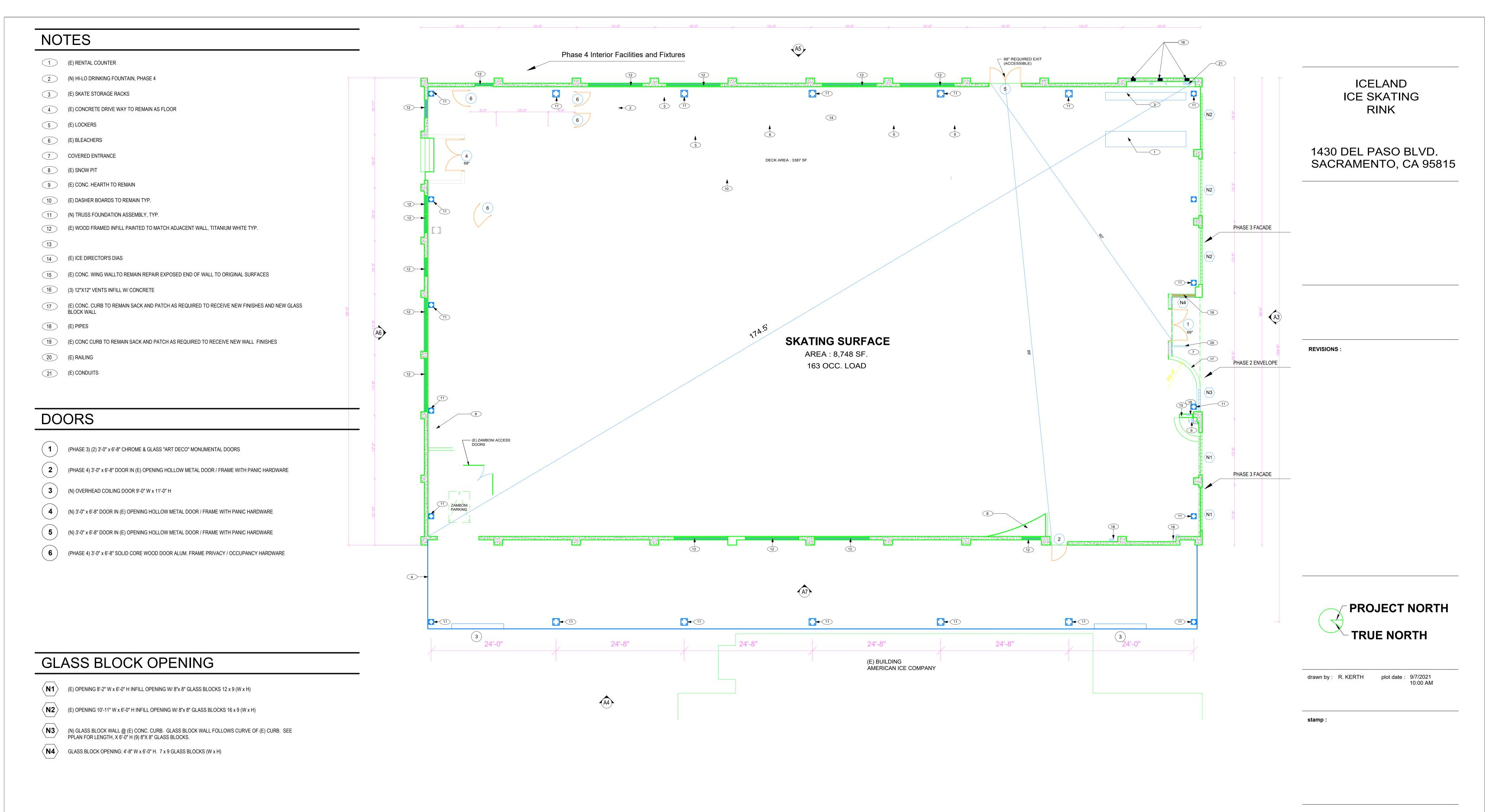
AMERICAN ICELAND L.L.C. 539 SOUTHGATE ROAD SACRAMENTO, CA 95815 CONTACT: ROB KERTH 916799-3121 / rob@kerth.us

SHEET INDEX

SHEET	SHEET NAME
A0	COVER SHEET
A1	SITE PLAN
A2	FLOOR PLAN
A3	NORTH ELEVATION
A4	EAST ELEVATION
A5	WEST ELEVATION
A6	SOUTH ELEVATION
A7	SECTION F-F
A8	AERIAL PHOTO VIEW MAP
A9	NORTH VIEWS OF DEL PASO BOULEVARD
A10	SOUTH VIEWS OF DEL PASO BOULEVARD
A11	DEL PASO/LOCHBRAE ALLEY VIEWS
A12	ROOF PLAN

COVER SHEET





1 FLOOR PLAN
SCALE: 1/8" = 1'-0"

SCALE: 1/8" = 1' 4'

FLOOR PLAN

sheet no. :

(PHASE 3) RESTORE NEON LIGHTING ON EACH LEVEL, FROM TOP: WHITE, TEAL, PURPLE, RED, ORANGE (ORIGINAL COLORS) (E) METAL SIGNAGE TOWER TO BE
PAINTED GREEN TO MATCH CERAMIC
TILES WITH METAL FINIAL TO BE PAINTED TITANIUM WHITE (PHASE 3) RESTORE NEON LETTERS ON FRONT REVEAL. TITANIUM WHITE. (E) METAL SIGNAGE TOWER SIDES TO BE
PAINTED TITANIUM WHITE (PHASE 3) RESTORE NEON LIGHTING IN SHADOW BOXES. RIGHT SIDE GOLD, LEFT — SIDE BLUE (ORIGINAL COLORS) (N) ALUMINUM WALL/FACADE PANELS, ANODIZED TITANIUM WHITE, TO COVER FRONT REVEAL OF METAL BÚILDING SHELL. EXAMPLE IS CEI MATERIALS R3000 FACADE SYSTEM. DIMENSIONS ARE INTEGER MULTIPLE OF EXISTING GLASS BLOCK DIMENSIONS +18'-2 1/2" T.O.S. (PHASE 3) RESTORE NEON WALL FLOOD, SKY BLUE (ORIGINAL COLOR) +0'-0" T.O.S. T.O.S. — (N) TEAL CERAMIC TILE (TYP.) TO MATCH (E) (E) METAL LETTER SIGNAGE TO BE PAINTED RED — (E) CONCRETE WALLS TO BE PAINTED TITANIUM WHITE (TYP.) (N) CHROME & GLASS "ART DECO" ENTRY DOORS SET IN GLASS BLOCK SURROUND – (E) GLASSBLOCK OPENING, TYP @ DEL PASO ELEVATION - (E) METAL LETTER SIGNAGE TO PAINTED GOLD AT (E) OPENING

ICELAND ICE SKATING RINK

1430 DEL PASO BLVD. SACRAMENTO, CA 95815


REVISIONS:

drawn by: R. KERTH plot date: 9/7/2021

stamp :

SCALE: 3/16" = 1'

NORTH
ELEVATION



1430 DEL PASO BLVD. SACRAMENTO, CA 95815

REVISIONS:

drawn by : R. KERTH plot date : 9/7/2021 10:00 AM

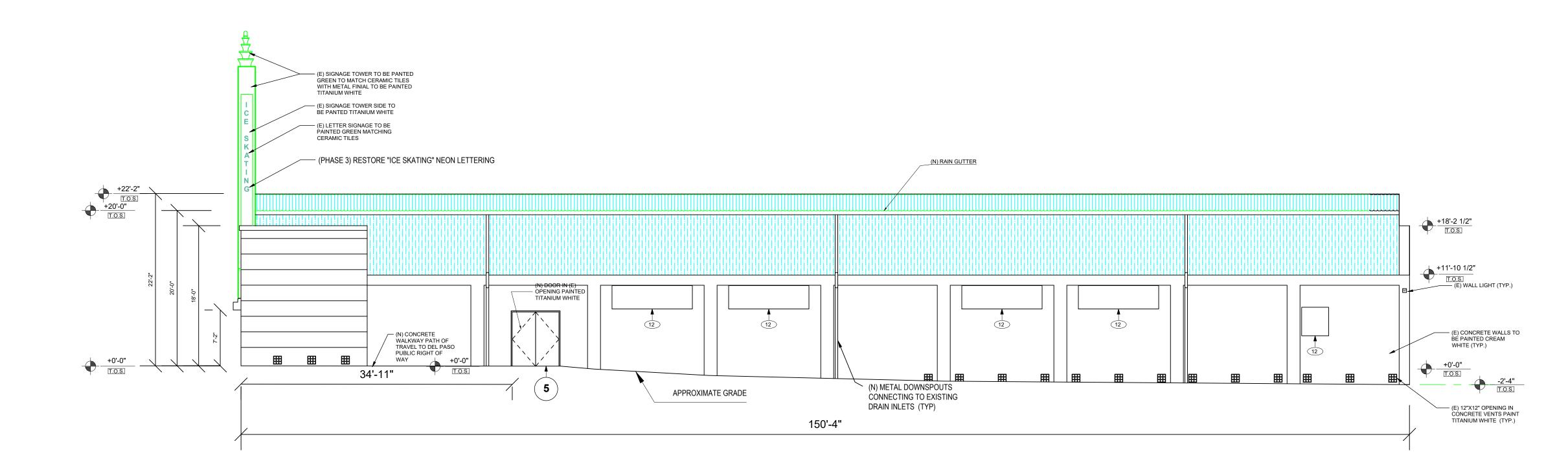
stamp

SCALE: 3/16" = 1' 4'

EAST ELEVATION

AZ

1430 DEL PASO BLVD. SACRAMENTO, CA 95815



NOTES

(E) WOOD FRAMED INFILL PAINTED TO MATCH ADJACENT WALL, TITANIUM WHITE TYP.

DOORS

(N) 3'-0" x 6'-8" DOOR IN (E) OPENING HOLLOW METAL DOOR / FRAME WITH PANIC HARDWARE

drawn by: R. KERTH plot date: 9/7/2021

stamp

REVISIONS:

SCALE: 1/8" = 1' 4'

WEST ELEVATION

1430 DEL PASO BLVD. SACRAMENTO, CA 95815

REVISIONS:

PAINT CONCRETE PILASTERS ON SIDES OF ENTRY AND CONCRETE WALL PANEL AT ENTRY TEAL GREEN TO MATCH (N) CERAMIC TILES ON NORTH SIDE OF BUILDING 18-2 ½" ABOVE REFERENCE (E) WALL PACK LIGHT (TYP.) 12 12 (E) CONCRETE STEPS (E) 12"X12" OPENINGS TO BE FILLED WITH CONCRETE — +0'-0" T.O.S. +0'-0" T.O.S. 1'-1" BELOW T. O. S. REFERENCE

NOTES

(E) WOOD FRAMED INFILL PAINTED TO MATCH ADJACENT WALL, TITANIUM WHITE TYP.

DOORS

(N) 3'-0" x 6'-8" DOOR IN (E) OPENING HOLLOW METAL DOOR / FRAME WITH PANIC HARDWARE

drawn by: R. KERTH

SOUTH **ELEVATION**

1430 DEL PASO BLVD. SACRAMENTO, CA 95815

REVISIONS :

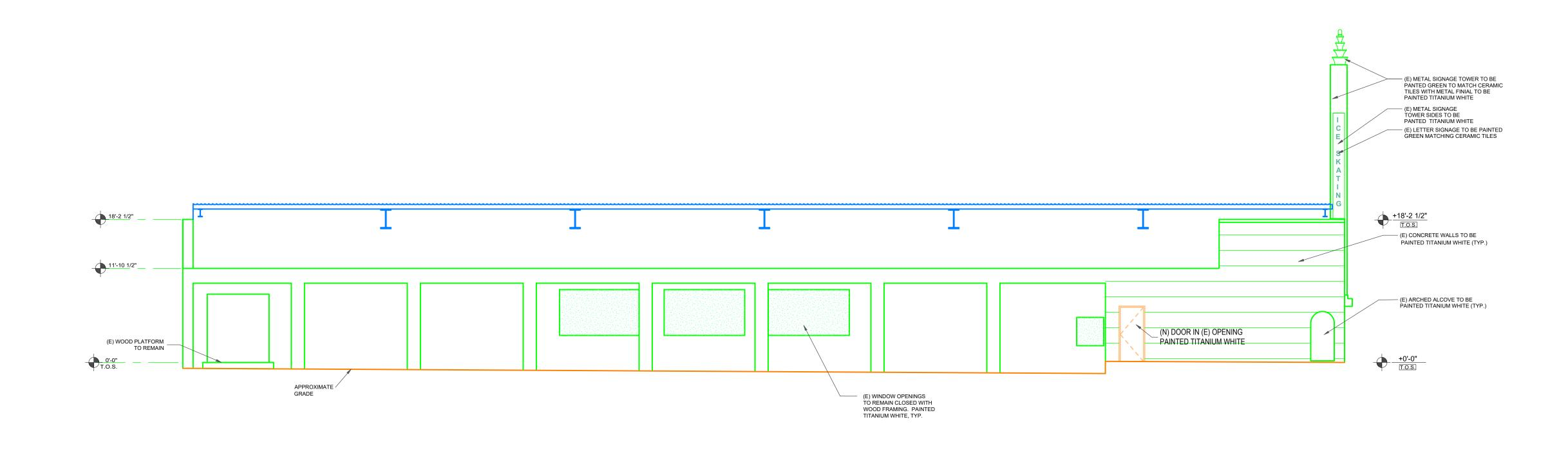
drawn by : R. KERTH plot date : 9/7/2021 10:00 AM

stamp

LE: 1/8" = 1' 4'

SECTION F-F

sheet no. :





DEL PASO BOULEVARD NORTH VIEWS A-E, SOUTH VIEWS 1-5. SEE SHEET A?

DEL PASO BOULEVARD-LOCHBRAE ROAD ALLEY SOUTH VIEWS 6-11, NORTH VIEWS F-K. SEE SHEET A?

ICELAND ICE SKATING RINK

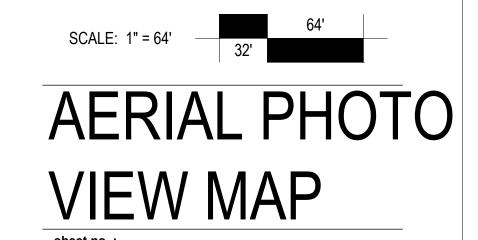
1430 DEL PASO BLVD. SACRAMENTO, CA 95815

REVISIONS:

PROJECT NORTH
TRUE NORTH

drawn by: R. KERTH plot date: 9/7/20

stamp :













1430 DEL PASO BLVD. SACRAMENTO, CA 95815

A C

NORTH VIEWS OF DEL PASO BOULEVARD, VIEWS A-E. SEE SHEET A9 FOR VIEW ANGLE LOCATIONS



SOUTH SIDE DEL PASO BOULEVARD PANORAMA

drawn by: R. KERTH plot date: 9/7/2021

stamp

PROJECT PHOTOS











1430 DEL PASO BLVD. SACRAMENTO, CA 95815

1

Z

3

4

5

SOUTHERLY VIEWS OF DEL PASO BOULEVARD, VIEWS 1-5. SEE SHEET A9 FOR VIEW ANGLE LOCATIONS



NORTH SIDE DEL PASO BOULEVARD PANORAMA

drawn by: R. KERTH plot date: 9/7/20

stamp

PROJECT PHOTOS











1430 DEL PASO BLVD. SACRAMENTO, CA 95815

8

9

10

DEL PASO BOULEVARD - LOCHBRAE ALLEY SOUTHERLY VIEWS 6-11.
SEE SHEET A9 FOR VIEW ANGLE LOCATIONS



11



F

DEL PASO BOULEVARD - LOCHBRAE ALLEY NORTHERLY VIEWS K-J. SEE SHEET A9 FOR VIEW ANGLE LOCATIONS











stamp :

REVISIONS:

G

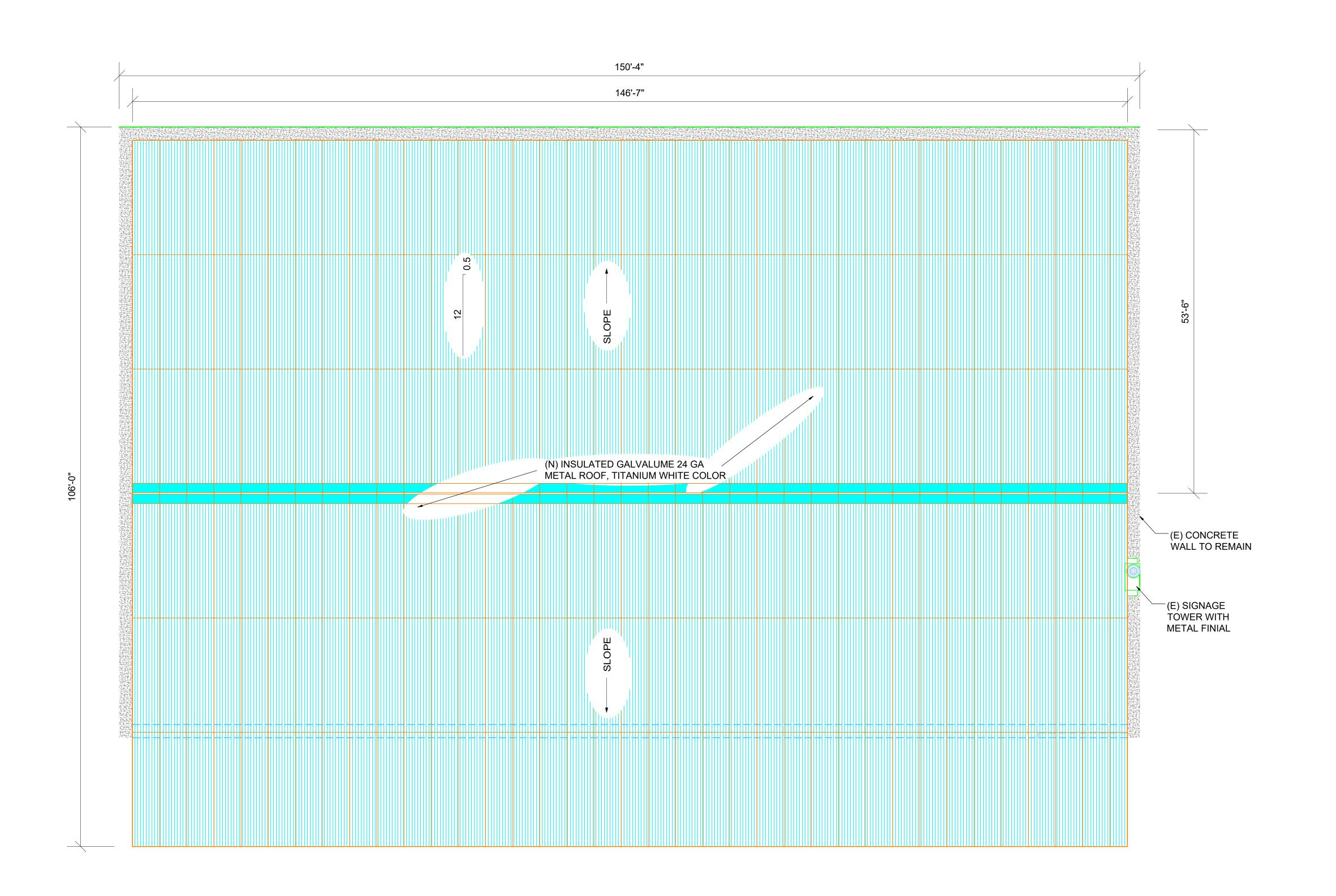
Н

K

PROJECT PHOTOS

۸ 1

1 PHOTOS OF DEL PASO BOULEVARD - LOCHBRAE ALLEY SCALE: NOT SCALED



1430 DEL PASO BLVD. SACRAMENTO, CA 95815

REVISIONS :

PROJECT NORTH

TRUE NORTH

drawn by : R. KERTH plot date : 9/7/2021 10:00 AM

stamp

CALE: 1/8" = 1' 4'

ROOF PLAN

sheet no. :